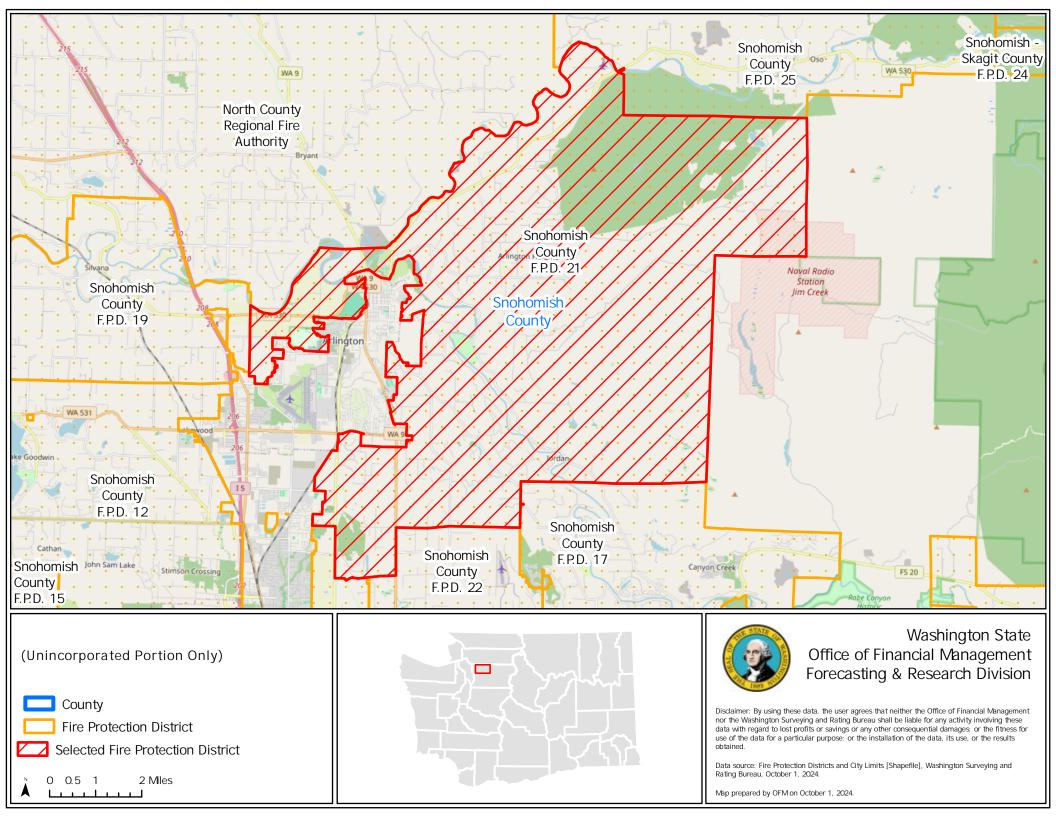
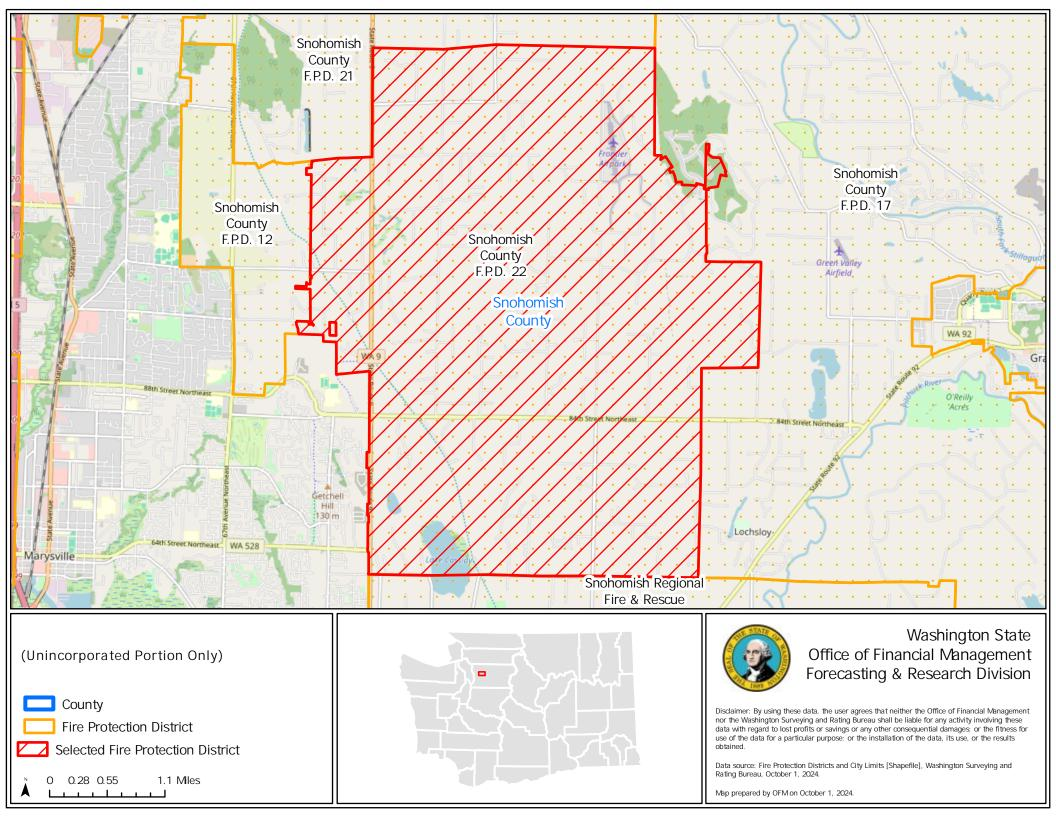
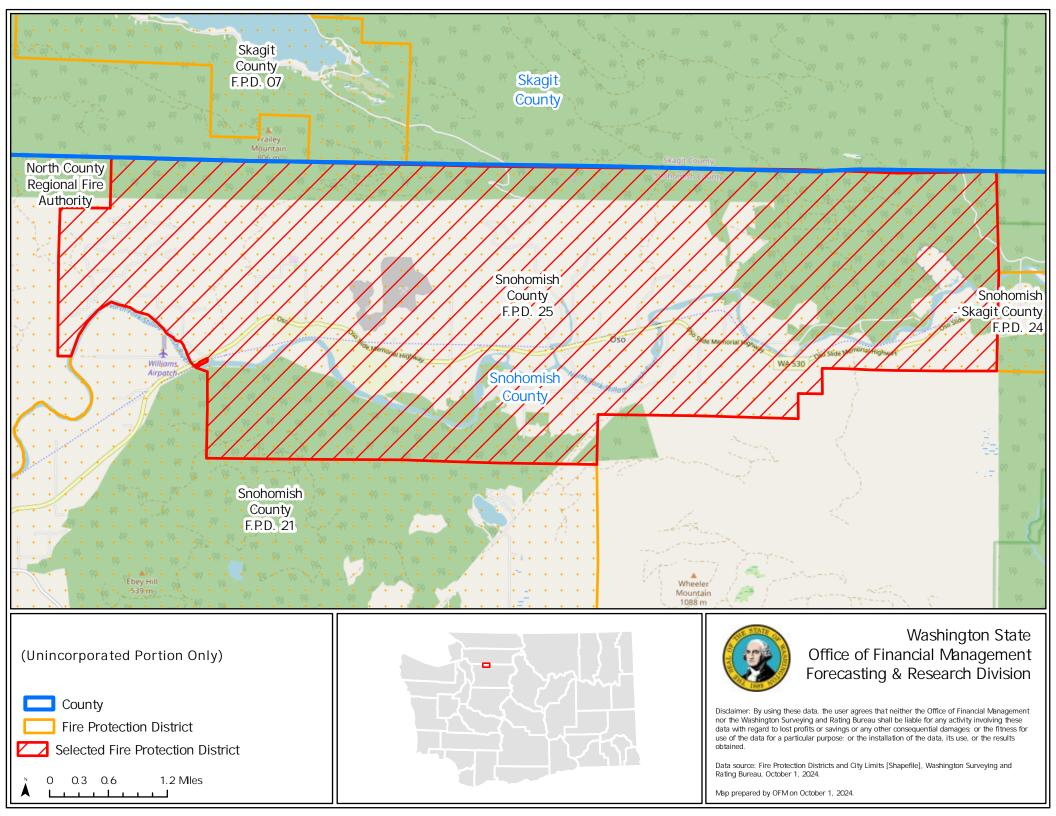
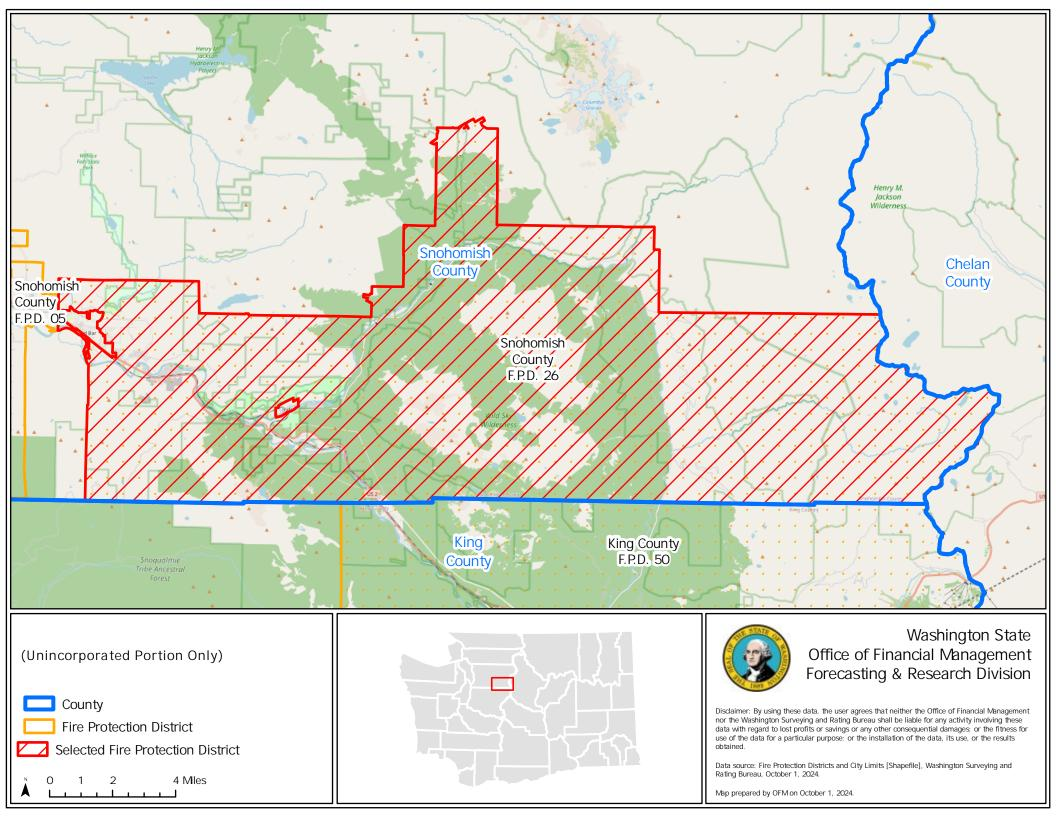


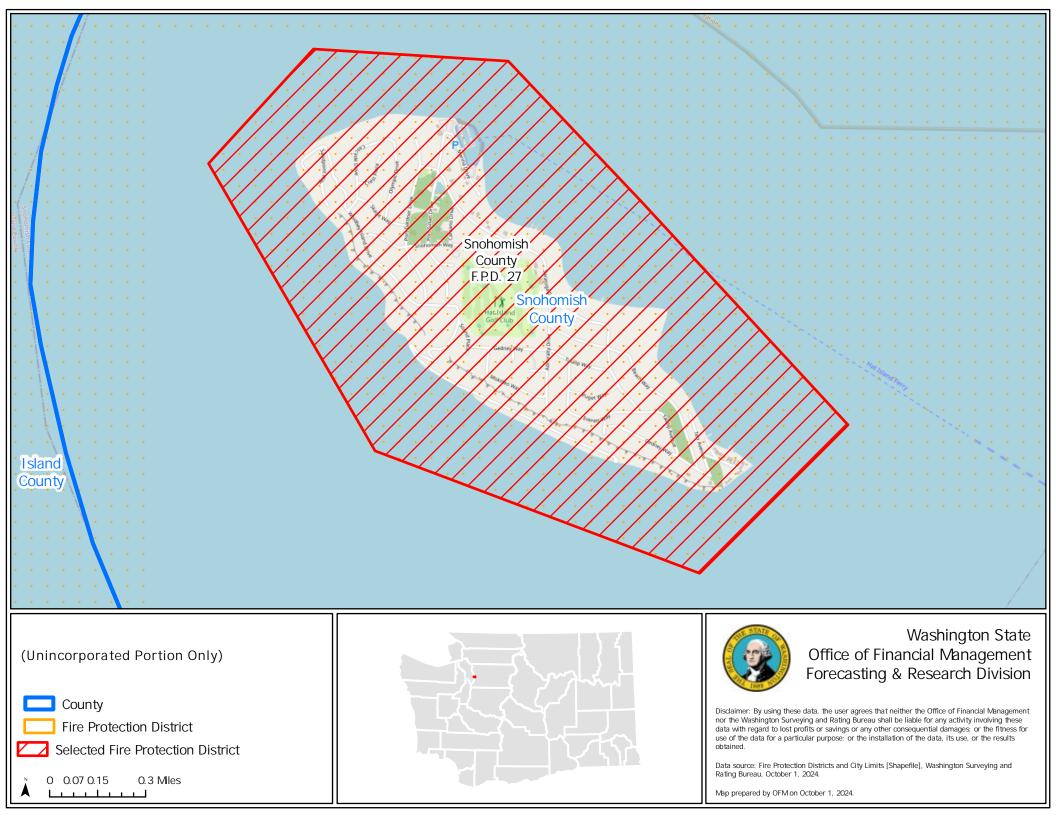
		0514	0		0004
Map prepared	bу	OFIVION	Uctoper	Т,	2024

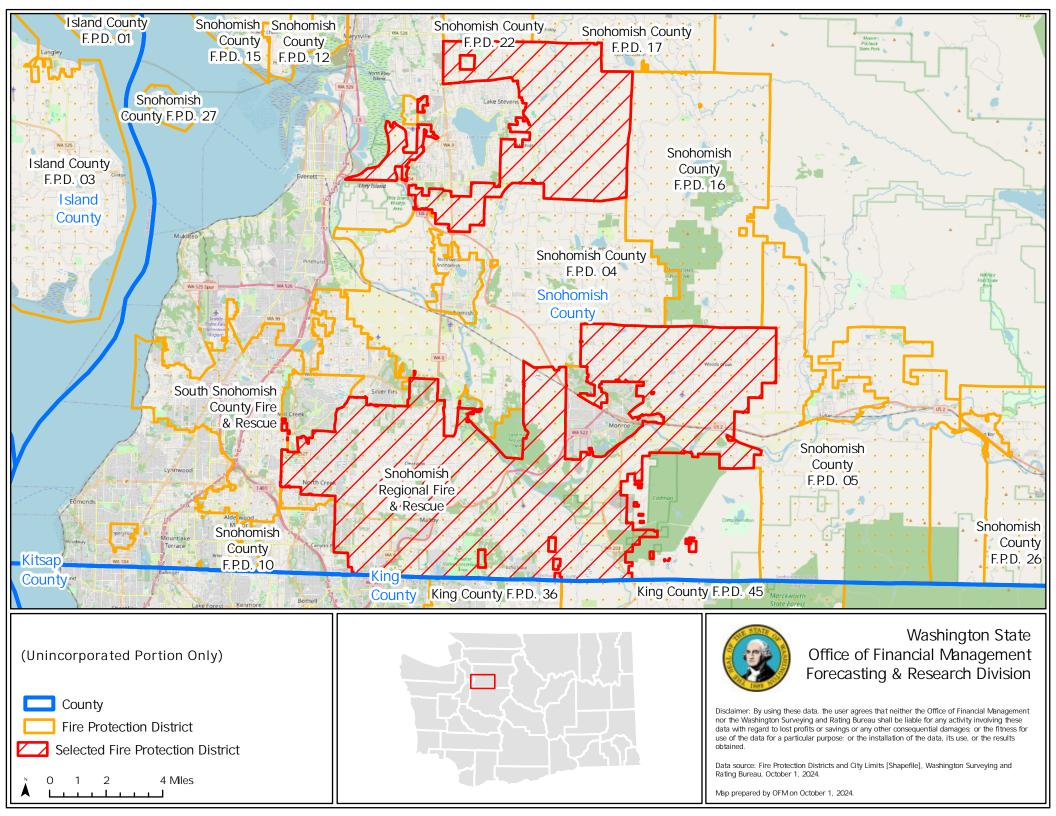


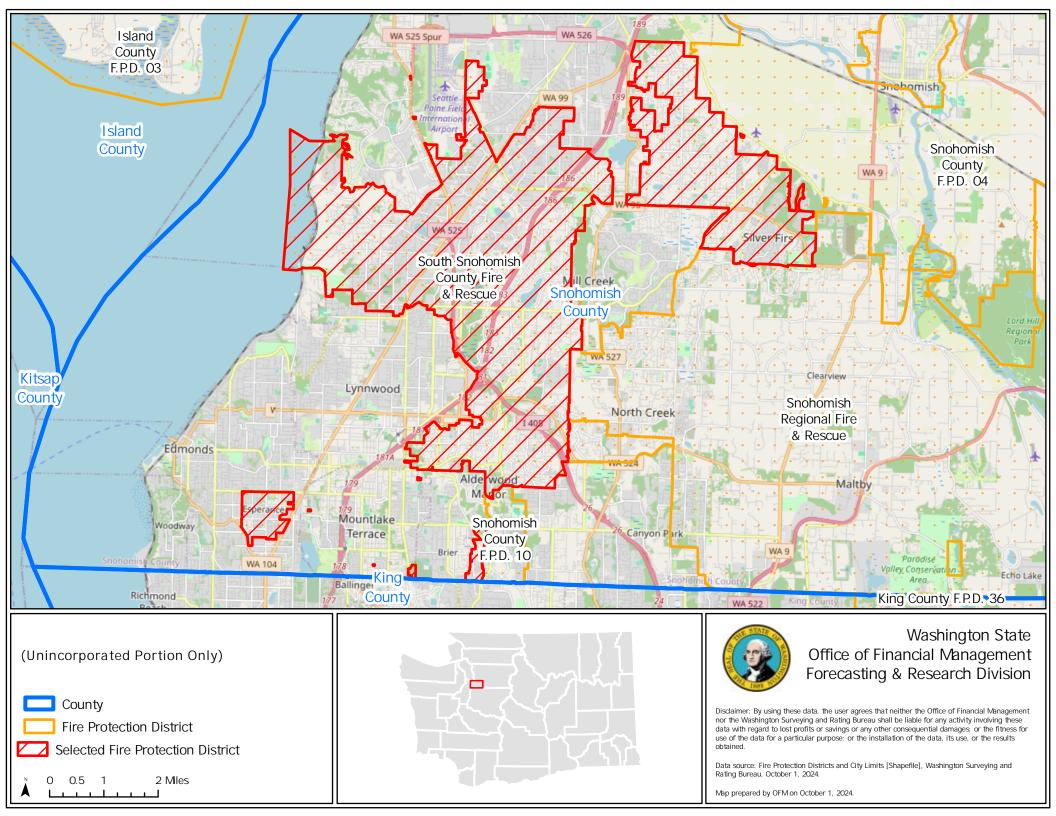


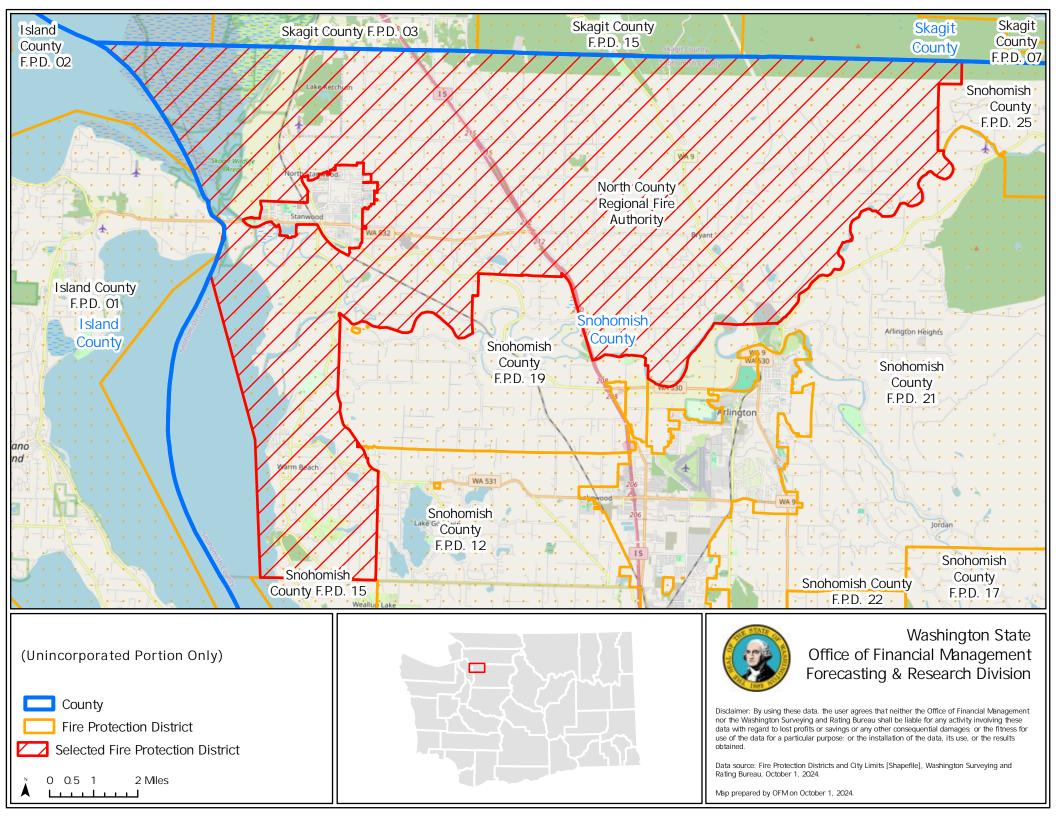


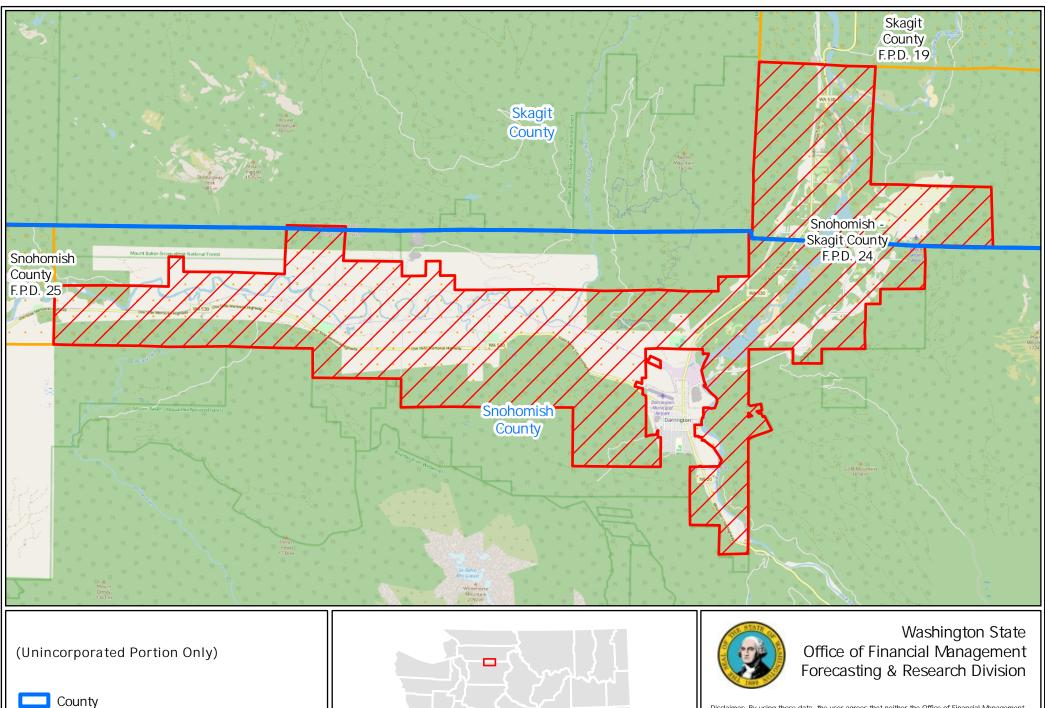












Fire Protection District

0.5 1

0

Selected Fire Protection District

2 Miles

Data source: Fire Protection Districts and City Limits [Shapefile], Washington Surveying and Rating Bureau, October 1, 2024.

Map prepared by OFM on October 1, 2024.

Disclaimer: By using these data, the user agrees that neither the Office of Financial Management nor the Washington Surveying and Rating Bureau shall be liable for any activity involving these data with regard to lost profits or savings or any other consequential damages or the fitness for use of the data for a particular purpose; or the installation of the data, its use, or the results obtained.